

THE CORPORATION OF THE TOWN OF GEORGINA

HERITAGE ADVISORY COMMITTEE

AGENDA

Wednesday, May 16th, 2018 6:30 PM Council Chambers

1. CALL TO ORDER

"We would like to begin today's meeting by acknowledging that the Town of Georgina is located over lands originally used and occupied by the First Peoples of the Williams Treaties First Nations and other Indigenous Peoples and thank them for sharing this land. We would also like to acknowledge the Chippewas of Georgina Island First Nation as our close neighbour and friend, one with which we strive to build a cooperative and respectful relationship."

- 2. ROLL CALL
- 3. INTRODUCTION OF ADDENDUM ITEMS
- 4. APPROVAL OF AGENDA
- 5. DECLARATIONS OF PECUNIARY INTEREST AND GENERAL NATURE THEREOF
- 6. ADOPTION OF MINUTES

Pages 1-5

- (1) Minutes of Georgina Heritage Committee meeting April 18th, 2018.
- 7. DELEGATIONS/SPEAKERS
- 8. PRESENTATIONS

Pages 6-33

(1) The New York Region Police Marine Unit at Jackson's Point – Maria Ahrens, Superintendent, Badge 682, York Regional Police, 3 District

- 9. CONSIDERATION OF REPORTS ON THE AGENDA
- 10. COMMUNICATIONS
 - (1) Council Resolution from April 18th, 2018 meeting.

Please be advised that Town Council at its April 18th meeting considered your correspondence (attached) and passed the following motion:

Moved by Councillor Sebo, Seconded by Councillor Harding

RESOLUTION NO. C-2018-0211

That Council endorse the request made by the Georgina Heritage Advisory Committee that one of the Committee's members be present while 26280 Park Road, the Johnston Family Burial Grounds, is surveyed.

Carried.

Pages 34-48

(2) Demolition Permits (April 1st, 2018 to April 30th, 2018)

11. OTHER BUSINESS

- (1) Plaques, proposal for Sutton plaque and regular one's for designated properties- Discussion
- (2) Cottages of Heritage Value Discussion
- (3) Heritage Awards Discussion
- (4) Arrange Tour of all registered properties in Georgina members' to go out on a weekend.
- (5) Designations (ongoing)
 - Suggestion: Mann Cemetery on Queensway North, Keswick
 - Suggestion: Railway and enterprise shipwreck
 - Suggestion: The Briars, stable and old tree
 - St. James Parish Hall, update if available
 - Ainsley Hill: Shouldice Property 216-235 Catering Road
 - Courting House, Lake Drive, Roll #137 388
- (6) Heritage Register updates (ongoing item)
- 12. CLOSED SESSION, IF REQUIRED
- 13. MOTION TO ADJOURN

Next Meeting: Wednesday June 27th, 2018



THE CORPORATION OF THE TOWN OF GEORGINA

HERITAGE ADVISORY COMMITTEE

MINUTES

Wednesday, April 18th, 2018 6:30 PM Council Chambers

1. CALL TO ORDER

The meeting was called to order at 6:33 p.m.

"We would like to begin today's meeting by acknowledging that the Town of Georgina is located over lands originally used and occupied by the First Peoples of the Williams Treaties First Nations and other Indigenous Peoples and thank them for sharing this land. We would also like to acknowledge the Chippewas of Georgina Island First Nation as our close neighbour and friend, one with which we strive to build a cooperative and respectful relationship."

2. ROLL CALL

The following Committee members were in attendance: Krista Barclay Wei Hwa Allan Morton Denise Roy, Vice Chair Terry Russell, Chair Councillor Frank Sebo

The following Committee members were absent with regrets: None.

The following staff member was in attendance: Sandra Dipietrantonio, Committee Services Coordinator

The following were in attendance: Sam Granni, Owner Benjamin Holthof, Cultural Heritage Specialist, Golder Associates Ltd. Michael Vani, Planner, Weston Consulting Mazin Yousif, Owner

- 3. INTRODUCTION OF ADDENDUM ITEMS None.
- 4. APPROVAL OF AGENDA

Moved by Allan Morton, Seconded by Krista Barclay

RESOLUTION NO. GHC-2018-0026

That the agenda be approved as presented.

Carried.

- 5. DECLARATIONS OF PECUNIARY INTEREST AND GENERAL NATURE THEREOF None.
- 6. ADOPTION OF MINUTES

Moved by Allan Morton, Seconded by Wei Hwa

RESOLUTION NO. GHC-2018-0027

- (1) Minutes of the Georgina Heritage Committee meeting held on March 21st, 2018.
- 7. DELEGATIONS/SPEAKERS None.
- 8. PRESENTATIONS
 - (1) Golder Associates Ltd. 36 Church Street

Benjamin Holthof, Cultural Heritage Specialist from Golder Associated Ltd. presented the Heritage Impact Assessment report for 36 Church Street.

Moved by Denise Roy, Seconded by Allan Morton

RESOLUTION NO. GHC-2018-0028

That the Georgina Heritage Advisory Committee receive the presentation, Heritage Impact Assessment Report provided by Benjamin Holthof, Cultural Heritage Specialist from Golder Associates Ltd. for 36 Church Street.

Carried.

(2) Continue Designation of 36 Church Street

Moved by, Councillor Frank Sebo

That the Georgina Heritage Advisory Committee approve to continue the designation of 36 Church Street.

Being that there was no seconder the motion was lost.

(3) Prior to Permit Approval for 36 Church Street

Moved by Denise Roy, Seconded by Councillor Frank Sebo

RESOLUTION NO. GHC-2018-0029

The Georgina Heritage Advisory Committee approve to reverse its motion regarding 36 Church Street and recommend that Council not pursue designation.

Carried.

Moved by Denise Roy, Seconded by Alan Morton

RESOLUTION NO. GHC-2018-0030

That the Georgina Heritage Advisory Committee recommends to Council that the historic structure at 36 Church Street abide by these conditions prior to permit approval

- 1. That the developer is responsible to obtain a Heritage Documentation Report
- 2. That the new development shall be named "Willoughby Plaza"
- 3. That the development incorporates into its design, the three most important character-defining elements from the historic structure which are the angled peaks, dichromatic brick quoining and the arched window openings.
- 4. That the Heritage Plaque be placed in the new development that describes the demolished structure and its importance architecturally and to the history of the community.
- 5. Items 3 and 4 shall be approved by the Georgina Heritage Advisory Committee prior to permit approval.

Carried.

- 9. CONSIDERATION OF REPORTS ON THE AGENDA None.
- 10. COMMUNICATIONS
 - (1) Demolition Permits (March 1^{st} to March 31^{st} , 2018)

Moved by Denise Roy, Seconded by Krista Barclay

RESOLUTION NO. GHC-2018-0031

That the Georgina Heritage Advisory Committee receive the Demolition Permits from March 1st to March 31st, 2018.

Carried.

- 11. OTHER BUSINESS
 - (1) Terms of Reference Original Terms of Reference – Second Revision

Moved by Allan Morton, Seconded by Denise Roy

RESOLUTION NO. GHC-2018-0032

That the Georgina Heritage Advisory Committee recommend the following changes to the Term of Reference. That the headings and subheadings be numbered, that the wording "months" be changed to "meetings", that the Mayor be Ex-Oficio and that where it states eight meetings that it does not include emergency or special meetings.

Carried.

- (2) Volunteer Wanted! For appointment to Georgina Heritage Advisory Committee
- (3) Plaques, proposal for Sutton plaque and regular one is for designated properties.

Terry Russell, Chair asked that each member take a look at the provided wording and provide their suggestions. Terry also requested that the wording template be given to Melissa Matt, Cultural services Representative for input as well. Was asked that the installation of the fountain and the Town of Georgina's 200 birthday be incorporated into the letter.

- (4) Designations (ongoing)
 - Suggestion: Mann Cemetery on Queensway North, Keswick
 - Suggestion: Railway and enterprise shipwreck
 - Suggestion: The Briars, stable and old tree
 - St. James Parish Hall, update if available
 - Ainsley Hill: Shouldice Property 216-235 Catering Road
 - Suggestion: Courting House, Lake Drive

- (5) Heritage Register updates (ongoing item)
 - MPAC list
- 12. CLOSED SESSION, IF REQUIRED
- 13. MOTION TO ADJOURN

Next Meeting: Next Meeting: Wednesday May 16th, 2018

Moved by Denise Roy, Seconded by Wei Hwa

RESOLUTION NO. GHC-2018-0033

That the meeting adjourn at 8:21 p.m.

Carried.

Sandra Dipietrantonio, Committee Services Coordinator

Terry Russell, Chair

York Regional Police Marine Facility Update - April 25, 2018







Presentation Summary

- YRP Marine Unit
- Project Overview
- Conceptual Design
- Heritage Considerations
- Construction Methodology
- Approvals Process
- Schedule





Background

- 2009 Property search commenced for land to construct a Marine Facility for York Regional Police.
- Contemplation of lease agreement for Town land at JP was not feasible
- May 24, 2017 York Regional Police Services Board announces Regional Council approval for the purchase of a portion of property at 20 Bonnie Boulevard in Jackson's Point for the construction of the Marine Facility.





- Marine Unit is staffed with 10 members
- Responsible for patrolling Lake Simcoe and York Region's waterways
- Responds for various calls for service





Underwater Recovery Unit (URT)

- Formed in 1982
- One of 6 dive teams across Ontario
- Provides a unique service








Page 10 of 48



Summer Fleet













Page 12 of 48

York Regional Police




Marine Facility

Project Overview

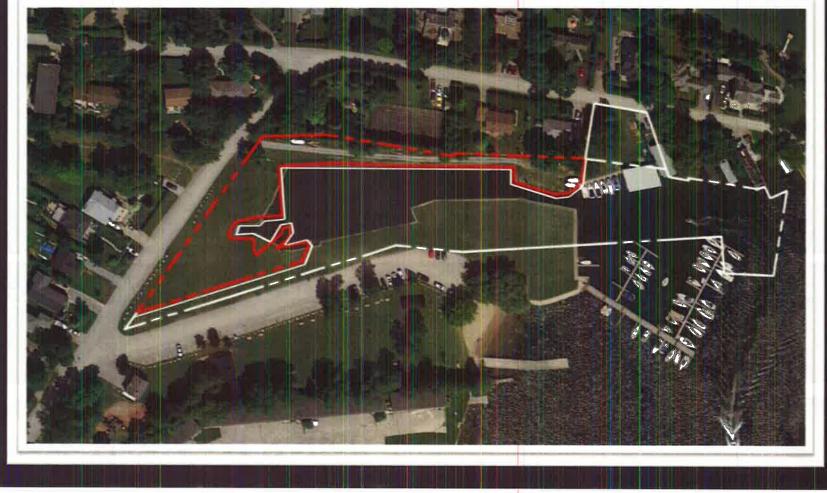


Previous Landscape






Red boundary - YRP land, white - MSR/Lalu






Proposed Location of Marine Unit







- 3 boat slips
- meeting/training room
- single vehicle garage
- Public entrance
- Office Area
- Locker Room & Storage Facilities





Conceptual Design – Elevation (North)



Page 18 of 48



Conceptual Design – Exterior Views





Page 19 of 48



Heritage Considerations

- Georgina Heritage Committee requested the site be considered as heritage site.
- The Town of Georgina requested a Heritage
 Impact Assessment be completed.
- A full Interpretative strategy was undertaken which produced a number of recommendations for the YRP Marine Facility.



Heritage Status Recommendations

- Enlarged reproductions of historic images be mounted on side of the building.
- An interpretative panel explaining the images, allowing for a method to tell the history of the area.
- Installation on the publicly accessible grounds adjacent of the building.



Elsure 17. Bendenings of the propriet VEP Mature Usir building. November 201.

The YRP building can be considered a continuity of historic land use as a 19th century harbour with an industrial handler. The new building continues this tradition with the industrial logislication, cladiding, location of a continues, and a continuer floors on the value.

Since part of this site will not be publicly accessible, the statistic of the building is the best versus for interpretation. The side of the building facing faci

Enlarged reproductions of historic images be mainted on side of the building; and,

 An interpretive pamel explaining the images, allowing for storytelling and a thought-provoking method to te the history of the area, be installed on the publically accessible grounds edgacent to the building

7.3.2.2 20 Bonnie Boulevard South Half

This section of the property holds the workshops for Bornia Boals and the manual, and is most closely associate to the Recreation, Social and Community Life and Connections Remain.

The south had of 55 former that want will remain in provide second to fair the foresenable fullyre, but may become public in the future as a part of an enhanced park.






Heritage Status – Building Images



Page 22 of 48



Heritage Status – Building Images



Page 23 of 48



Heritage Status





Heritage Status










Page 25 of 48



Heritage Status - YRP





Construction Methodology

- Design Build Agreement with MSR/Lalu Jackson's Point Inc. to construct the new Marine Facility.
- Gillam Group Inc. is the Construction Manager for the project and is the "Constructor" under the Ministry of Labor Guidelines.
 - Adopted construction methodologies allowing for a streamlined design build process.
 - Focused on meeting the needs of YRP, while bringing best value to the project and meeting the Towns requirements.
 - Providing a state of the art facility to serve the residents and visitors to the community.



Safety of Site

- Gillam Group has an award-winning safety record and a stringent Safety Policy and Procedures.
- This project has some work over water and special procedures have been put in place to manage the work.
- All Trade contractors must adhere to these procedures prior to coming on site.

Safety First at all times!

Ministry of Natural Resources has approved Gilliam's methodology

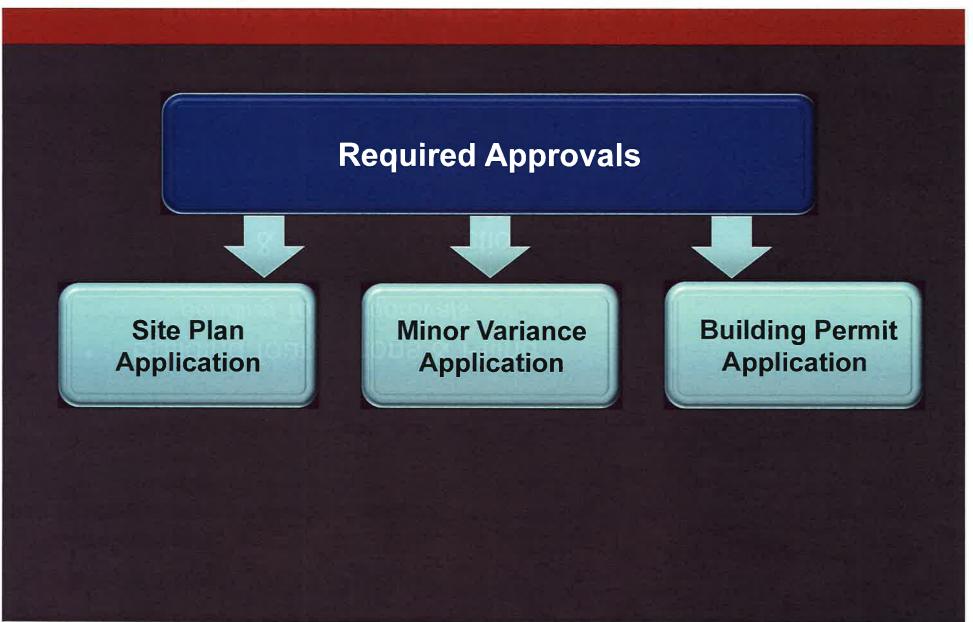


Security of Site

- Lockable chain-link fence installed around the site
 - Locked at all times while personal are not on site.
- Boom and Filter Screen installed at the narrows
 - Keeps construction debris which may fall into the water within a secure area to allow for controlled clean up.
 - Keeps public from sailing into the site from the lake while construction is underway.

Ministry of Natural Resources has approved our methodology







Construction Schedule


- Building foundations & Piling
 pending Town approvals
- Building & Site Construction
- Finishing Trades & Commissioning
- Project Completion

Detailed critical path Schedule is being monitored weekly by project team









Page 33 of 48

Buildin	g Permit List	•			BP5020 Date : N	/lay 03, 2018	Page : Time :	1 9:40 am
Permit Ty Permit No District : Area : Plan :	.: All All All All All		t	Block : Section : Town : District Lot : Zone :	All All All All All			
.ot : Project Co ssue Date completed		8] To [30 Apr 2018]		Permit Status Print Permit v Print Name a	w/ No Inspec		de Owner's	s Phone #)
Permit No	. Owner Name		Issue Date	Roll No.		Project Value)	Fee
70439	Address;		11-Apr-2018	000 10964000.0000 District: Area:		40,000.00 Zone: Expiry Date:		4,720.70 019
			Cont	Project Address: 26003 WARDEN AVE Contractor Name: Construction Purpose: SINGLE FAMILY DWELI			·	
	Legals:		0011011001					
170923	Address:		04-Apr-2018	000 12287100.0000 District:		3,000,000.00 Zone:	:	10,730,98
	Legals:		Cont	Area: Expiry Date: 04-Apr-2019 Project Address: 7 WEDGEWOOD MEWS Contractor Name: Construction Purpose: SINGLE FAMILY DWELLING				
171024			13-Apr-2018	000 12378400 0000		75,000.00		1,143.4
	Address:		Proj	District: Area: ect Address: 75 OSBOU	RNE ST	Zone: Expiry Date:	:	·
	Legals:			ractor Name: ion Purpose: MODULAR I		GARDEN SUIT	E	
71067	Address:		24-Apr-2018	000 14424400.0000 District:		400,000.00 Zone:	:	4,974.07
	Legals:		Cont	Area: ect Address: 161 PLEAS, ractor Name: ion Purpose: NEW 2 STO		Expiry Date: FAMILY DWEL		019
180013	Address:		18-Apr-2018	000 07016900.0000 District:		300,000.00 Zone:		7,587.1
			Cont	Area: ect Address: 9 QUEEN S ractor Name:		Expiry Date:	·	
	Legals:		Construct	ion Purpose: SINGLE FAN APARTMEN		ING WITH ACC	CESSORY	
180064	Address:		19-Apr-2018	000 14076500.0000 District: Area:		800,000.00 Zone: Expiry Date:	:	7,415.65 019
			Cont	ect Address: 332 IRENE ractor Name: ion Purpose: CONSTRUC			·	
	Legals:							
180071	Address:		19-Apr-2018	000 14406200.0000 District: Area:		45,000.00 Zone: Expiry Date:		744.80)19
			Cont	ect Address: 230 ROYAL ractor Name: ion Purpose: REAR ADDI	TIÓN, FRON	T PORCH, RE	ATTACH/N	
	Legals:	1 via	1	FOUNDATIC	ON FOR EXIS	TING REAR D	ECK.	

Buildin	RATION OF THE ng Permit List E - NEW & AD	•			BP5020 Date :	May 03, 2018	Page : Time :	2 9:40 am
Permit Typ Permit No District : Area : Plan : Lot : Project Co Issue Date Completed	5. : All All All All All All ode : All	8] To [30 Apr 2018]	_		All us: All	ections Since: s: No (Hid	de Owner's	Phone #)
-	o. Owner Name		Issue Date	Roll No.		Project Value)	Fee
180076	Address:		Cont	000 05163600.0000 District: Area: lect Address: 26 ROUT ractor Name:		550,000.00 Zone Expiry Date	•	4,253.00 19
	Legals:		Construct	ion Purpose: SINGLE F		LING		
180087	Address:			000 11836000.0000 District: Area: ect Address: 5322 OLD ractor Name:	HOMESTEA	100,000.00 Zone Expiry Date D RD	:	944.00 19
	Legals:		Construct	ion Purpose: ADDITION	I TO AN EXIS	TING HOUSE		
180111	Address:		-	000 07105900.0000 District: Area: ect Address: 110 NORT	гн st	10,000.00 Zone Expiry Date	:	311.00 19
	Landar		Construct	ion Purpose: PORCH R	EPAIR/REPL	ACEMENT		
180125	Legals: Address:		-	000 12812000.0000 District: Area: ect Address: 43 LAKE	DR E	15,000.00 Zone Expiry Date:	:	878.91 19
				ractor Name: ion Purpose: FRONT AI		PORCH		
180131	Legals: Address:		09-Apr-2018	000 12759400.0000 District:		300,000.00 Zone:		4,856.07
	Legals:		Cont	Area: ect Address: 816 NOR ractor Name: ion Purpose: NEW SIN(Expiry Date	: 09-Apr-20	19
180152	Address:			000 04238700 0000 District: Area: ect Address: 6 SUMAC	H DR	200,000.00 Zone: Expiry Date:	:	1,018.64 19
	Legals:			ractor Name: ion Purpose: RAISE EX ENGINEE ADDITION	RED PAD & C	SE AND RENO\ CONSTRUCT A I		
180161	Address:	-9	30-Apr-2018	000 02425000.0000 District: Area:		400,000.00 Zone: Expiry Date:	÷	6,645.57 19
	Legals:		Cont	ect Address: 24122 WE ractor Name: ion Purpose: SINGLE U		I I III		

CORPORATION OF THE TOWN OF GI Building Permit Listing HOUSE - NEW & ADDITIONS			BP5020 Pag Date : May 03, 2018 Tim	
Permit Type : All Permit No. : All District : All Area : All Plan : All Lot : All Project Code : All			All All All All All All No Inspections Since :	
Issue Date : [01 Apr 2018] To [30 Apr 201 Completed Date : All	8]	Print Name and	Address : No (Hide Ow	ner's Phone #)
Permit No. Owner Name	Issue Date Rol	l No.	Project Value	Fee
180180 Address:	Project A	09865300,0000 District: Area: ddress: 16 QUIET HEI r Name: GLADEBROOI		6,107.38 pr-2019
Legals:			SINGLE FAMILY DWELLING	
180181 Address:		13849600.0000 District: Area: .ddress: 1951 METRO	300,000.00 Zone: Expiry Date: 25-A RD N	5,388.52 pr-2019
Legals:	Contracto			
180205 Address:	·	13151400.0000 District: Area: ddress: 776 CHURCH r Name:	500,000.00 Zone: Expiry Date: 25-A ILL LANE	5,610.18 pr-2019
Legals:			Single Family Dwelling	
Summary For This Run: No. of HOUSE - NEW & ADDITIONS Listed Total Construction Value : Total Fees :		17 7,335,000.00 73,330.03		

-	<pre>9 Permit Listing - ALTERATIONS</pre>				
Permit Type Permit No. District : Area : Plan : Lot : Project Coo Issue Date Completed	e: All : All All All All All All All de: All : [01 Apr 2018] To [30 Apr 2018]		Block : All Section : All Town : All District Lot : All Zone : All Permit Status : All Print Permit w/ No Insp Print Name and Addres		r's Phone #)
Permit No.	Owner Name	Issue Date	Roll No.	Project Value	Fee
170250	Address:	Cont	000 14504400.0000 District: Area: ject Address: 68 RIVEREDGE DR ractor Name: tion Purpose: LEGALIZING - CONVI	10,000.00 Zone: Expiry Date: 11-Apr- ERTING AN EXISTING GA	
	Legals:		APARTMENT IN THE		
180081	Address: Legals:	Cont	000 14483300.0000 District: Area: ject Address: 88 RIVERGLEN DR ractor Name: ion Purpose: LEGALIZE INTERIOR	30,000.00 Zone: Expiry Date: 30-Apr- RENOVATION IN THE BA	
80118	Address:	Cont	000 14647100.0000 District: Area: ject Address: 209 THE QUEENSW/ ractor Name: ion Purpose: INTERIOR RENOVATI		
	Legals:	Constitution	INCLUDE INSULATIO	N, VAPOUR BARRIER, D SAME SIZE), PLUMBING	RYWALL,
80160	Address: Legals:	Cont	000 14115700.0000 District: Area: ject Address: 334 HOLLYWOOD Di ractor Name: ion Purpose: INTERIOR RENOVATI		1,124.83 2019
80188	Address:	Cont	000 14294967,0000 District: Area: ject Address: 73 IAN DR ractor Name: ion Purpose: INTERIOR RENOVATI		
180189	Legals: Address:		CREATE A SECONDA 000 12046300.0000 District: Area: ject Address: 411 BOUCHIER ST ractor Name:	500,000.00 Zone: Expiry Date: 05-Apr-	810.00 2019
	Legals:	Construct	ion Purpose: INTERIOR RENOVATI MAIN AND SECOND F		IOISTS ON
180215	Address:	Cont	000 04414200.0000 District: Area: ject Address: 38 BLUE HERON DR ractor Name: tion Purpose: REPAIR TO CLADDIN FIRE DAMAGE		

CORPORATION OF THE TOWN OF Building Permit Listing		BP5020 Page: 5 Date: May 03, 2018 Time: 9:40 an	n
HOUSE - ALTERATIONS			
Permit Type : All	Block :	All	
Permit No.: All District : All	Section : Town :	All	
Area : All	District Lot	All : All	
Plan : All	Zone :	All	
Lot: All	Permit Stat		
Project Code : All		t w/ No Inspections Since :	
Issue Date : [01 Apr 2018] To [30 Apr	r 2018] Print Name	and Address : No (Hide Owner's Phone :	#)
Completed Date : All			
Permit No. Owner Name	Issue Date Roll No.	Project Value	Fee
180229	04-Apr-2018 000 09868936.0000	25,000.00 534	4.60
Address:	District:	Zone:	
	Area:	Expiry Date: 04-Apr-2019	
	Project Address: 80 KERF0	JOT CRES	
	Contractor Name:		
	Construction Purpose: FINISH BA	SEMENT	
Legals:			
180265	25-Apr-2018 000 14097500.0000	2,000.00 1,030	6.80
Address:	District:	Zone:	
	Area:	Expiry Date: 25-Apr-2019	
	Project Address: 346 ANNS Contractor Name:	HIELADR	
	Construction Purpose: LEGALIZE	FINISHED BASEMENT	
Legals:			
			-
180295 Address:	27-Apr-2018 000 14293716.0000 District:	25,000.00 403 Zone:	5.00
Audress.	Area:		
	Project Address: 100 CRIT	Expiry Date: 27-Apr-2019	
	Contractor Name:		
		DENOVATION EINISHED BASEMENT	
	Construction Purpose: INTERIOR	ILINOVATION I INISTED DASEIVIENT	

 $\left[\begin{array}{c} 1 \\ 1 \\ 1 \end{array} \right] = \left[\begin{array}{c} 1 \\ 1 \\ 1 \\ 1 \end{array} \right] = \left[\begin{array}{c} 1 \\ 1 \\ 1 \\ 1 \\ 1 \end{array} \right] = \left[\begin{array}{c} 1 \\ 1 \\ 1 \\ 1 \\ 1 \end{array} \right] = \left[\begin{array}{c} 1 \\ 1 \\ 1 \\ 1 \\ 1 \end{array} \right] = \left[\begin{array}{c} 1 \\ 1 \\ 1 \\ 1 \\ 1 \\ 1 \end{array} \right]$

11

CORPORATION OF THE TOWN OF GEORGIN Building Permit Listing HOUSE - ACCESSORY BUILDING Permit Type : All Permit No. : All District : All Area : All Plan : All Lot : All Project Code : All Issue Date : [01 Apr 2018] To [30 Apr 2018] Completed Date : All		Block : All Section : All Town : All District Lot : All Zone : All Permit Status : All Print Permit w/ No Inspec Print Name and Address	ctions Since : : No (Hide Owner's Pho	0 am
Permit No. Owner Name	Issue Date	Roll No.	Project Value	Fee
180014 Address: Legals:	Cont	000 07016900.0000 District: Area: ject Address: 9 QUEEN ST tractor Name: tion Purpose: DETACHED GARAGE W	25,000.00 Zone: Expiry Date: 18-Apr-2019 /ITH CARPORT AND PORCH	306.00
180089 Address: Legals:	Cont	000 05096500.0000 District: Area: ject Address: 46 PINECREST RD tractor Name: tion Purpose: STORAGE DETACHED	40,000.00 Zone: Expiry Date: 11-Apr-2019 GARAGE	311.00
180114 Address: Legals:	Cont	000 02119800.0000 District: Area: ject Address: 46 KALEVI RD tractor Name: tion Purpose: DETACHED GARAGE	60,000.00 Zone: Expiry Date: 19-Apr-2019	311.00
180149 Address: Legals:	Cont	000 14115700.0000 District: Area: ject Address: 334 HOLLYWOOD DR tractor Name: tion Purpose: New detached garage	15,000.00 Zone: Expiry Date: 11-Apr-2019	311.00
180204 Address: Legals:	Cont	000 14093500.0000 District: Area: ject Address: 313 ANNSHIELA DR tractor Name: tion Purpose: GARAGE FOR PERSON	15,000.00 Zone: Expiry Date: 27-Apr-2019 IAL STORAGE	311.00
180217 Address: Legals:	Cont	000 01631100.0000 District: Area: ject Address: 24404 PARK RD tractor Name: tion Purpose: DETACHED GARAGE F	30,000.00 Zone: Expiry Date: 23-Apr-2019 OR PERSONAL STORAGE	311.00
Summary For This Run: No. of HOUSE - ACCESSORY BUILDING Listed : Total Construction Value : Total Fees :		6 185.000.00 1,861.00		

Building	ATION OF THE TOWN OF GEO g Permit Listing - DECK	RGINA		BP5020 Page: 7 Date: May 03, 2018 Time: 9	:40 am
Permit Typ Permit No. District : Area : Plan :	: All All All All		Block : Section : Town : District Lot : Zone :	All All All All All	
Lot : Project Co ssue Date Completed			Permit Status : Print Permit w/ Print Name and	No Inspections Since :	'hone #)
Permit No.	Owner Name	issue Date	Roll No.	Project Value	Fee
180025	Address:		000 12333700.0000 District: Area: ject Address: 943 LAKE DF	10,000.00 Zone: Expiry Date: 19-Apr-201 R N	306.00 9
	Legals:		ractor Name: ion Purpose: NEW DECK A	ROUND POOL	
180084	Address:	Cont	000 09400900.0000 District: Area: ject Address: 41 LAKE DR ractor Name: ion Purpose: EXTEND UNC	10,000.00 Zone: Expiry Date: 04-Apr-201 N COVERED REAR DECK BY 12'	311.00 9
	Legals:				
80126	Address:		000 13436800.0000 District: Area: ject Address: 97 FARLEY C	5,000.00 Zone: Expiry Date: 19-Apr-201 CIR	311.00 9
	Legals:		ractor Name: ion Purpose: DECK AT THE	REAR OF THE HOUSE	
80145	Address:	03-Apr-2018	000 09660900 0000 District: Area:	5,000.00 Zone: Expiry Date: 03-Apr-201	311.00 9
	Legals:	Cont	ject Address: 129 FIRST A ractor Name: ion Purpose: DECK AT THE		
80187	Address:	19-Apr-2018	000 14512400.0000 District: Area:	4,000.00 Zone: Expiry Date: 19-Apr-201	248.00
	Legals:	Cont	ject Address: 195 CAMERO ractor Name: ion Purpose: LEGALIZE RE	ON CRES	5
80194	Address:	25-Apr-2018	000 14706730.0000 District: Area: ject Address: 59 AMBERVI	5,000.00 Zone: Expiry Date: 25-Apr-201	311.00 9
	Legals:	Cont	ractor Name:	INGLE UNIT SINGLE FAMILY DWELL	ING
180206	Address:	19-Apr-2018	000 03535100.0000 District:	3,000.00 Zone:	311,00
	Legals:	Cont	Area: ject Address: 57 MAPLE A ractor Name: ion Purpose: REAR DECK	Expiry Date: 19-Apr-201 /E	-

CORPORATION OF THE TOWN OF GEORG Building Permit Listing			BP5020 Date:	May 03, 2018	Page: 8 Time: 9:40 am
HOUSE - DECK					
Permit Type : All Permit No. : All District : All Area : All Plan : All Lot : All Project Code : All Issue Date : [01 Apr 2018] To [30 Apr 2018] Completed Date : All			All tus: All	pections Since : ss : No (Hid	e Owner's Phone #)
Permit No. Owner Name	Issue Date	Roll No.		Project Value	Fee
180212 Address: Legals:	Cont	000 04285200.0000 District: Area: ject Address: 36 ISLE ractor Name: ion Purpose: DECK FC		3,000.00 Zone: Expiry Date: JNIT DWELLING	
180237 Address: Legals:	Cont	000 13948203.0000 District: Area: ject Address: 52 TIMBE ractor Name: ion Purpose: NEW RE/		5,000.00 Zone: Expiry Date:	
Summary For This Run: No. of HOUSE - DECK Listed : Total Construction Value : Total Fees :		9 50,000.00 2,731.00			



Ĩ

t Listing			Date :	May 03, 2018	Time :	9:40 am
URE						
		Zone : Permit St Print Perr	All atus : All nit w/ No Inspe		de Owner's	s Phone #)
ame	Issue Date	Roll No.		Project Value	9	Fee
	Cont	ractor Name:		Zone Expiry Date	: : 27-Apr-2(150.00 019
	Cont			Zone Expiry Date	: : 18-Apr-20	150.00 019
	t Listing SURE Apr 2018] To [30 Apr 2018] Iame	Apr 2018] To [30 Apr 2018] ame Issue Date 27-Apr-2018 Pro Contruct 18-Apr-2018 Pro,	Block : Sure Block : Section : Town : District Li Zone : Permit St Print Perr Print Narr Print Narr Print Narr Print Narr Print Address: 15 SED Contractor Name: Construction Purpose: POOL E 18-Apr-2018 000 14578500.0000 District: Area: 18-Apr-2018 000 14578500.0000 District: Area:	t Listing SURE Block : All Section : All Section : All District Lot : All District Lot : All District Lot : All Permit Status : All Permit Status : All Permit Status : All Permit Status : All Print Permit W/ No Inspe Print Name and Address Iame Issue Date Roll No. 27-Apr-2018 000 14690756.0000 District: Area: Project Address: 15 SEDGEMOOR DR Contractor Name: Construction Purpose: POOL ENCLOSURE I 18-Apr-2018 000 14578500.0000 District: Area: Area: Project Address: 379 LAKE DR S	t Listing SURE Block : All Section : All Town : All District Lot : All Zone : All Permit Status : No (Hi 27-Apr 2018] 000 14690756.0000 35,000.00 District: Zone Area: Expiry Date Project Address: 15 SEDGEMOOR DR Contractor Name: Construction Purpose: POOL ENCLOSURE INGROUND PC 18-Apr-2018 000 14578500.0000 15,000.00 District: Zone Area: Expiry Date Project Address: 379 LAKE DR S	t Listing SURE Block : All Section : All Town : All District Lot : All Zone : All Apr 2018] To [30 Apr 2018] Print Permit VN Inspections Since : Iame Issue Date Roll No. Project Value 27-Apr-2018 000 14690756.0000 27-Apr-2018 000 14690756.0000 35,000.00 District: Zone : Area: Expiry Date: 27-Apr-2018 Contractor Name: Contractor Name: Construction Purpose: POOL ENCLOSURE INGROUND POOL 18-Apr-2018 000 14578500.0000 15,000.00 District: Zone: Area: Expiry Date: 18-Apr-20 Project Address: 379 LAKE DR S Expiry Date: 18-Apr-20

Buildin	RATION OF THE TOWN OF GEORGIN g Permit Listing ; SYSTEM			BP5020 Date : N	lay 03, 2018	Page : Time :	10 9:40 am
Permit Typ Permit No District : Area : Plan : Lot : Project Co Issue Date Completed	.: All All All All All All Dde: All		Block : Section : Town : District Lot : Zone : Permit Status Print Permit w Print Name ar	// No Inspec		de Owner's	Phone #)
Permit No	. Owner Name	Issue Date	Roll No.		Project Value	1	Fee
180023	Address: Legals:	Cont	000 03491200.0000 District: Area: ject Address: 67 SUNNID/ ractor Name: tion Purpose: NEW SEPTI(20,000.00 Zone: Expiry Date:		1,071.00 019
180078	Address:		000 04453700.0000 District: Area: ject Address: 521 DUCLO ractor Name:	S POINT RD	25,000.00 Zone: Expiry Date:		1,087.00 019
	Legals:		ion Purpose: SEPTIC SYS	TEM FOR S	INGLE FAMIL	Y DWELLI	NG
180162	Address:	27-Apr-2018	000 02425000.0000 District: Area:		20,000.00 Zone: Expiry Date:		1,087.00)19
	Legals:	Cont	ject Address: 24122 WEIF ractor Name: ion Purpose: SEPTIC SYS			Y DWELLI	NG
180174	Address:	Cont	000 05055700.0000 District: Area: ject Address: 9525 OLD H ractor Name: tion Purpose: NEW SEPTIO		25,000.00 Zone: Expiry Date: RD	:	1,087.00)19
180185	Legals:	02 4 == 2019	000 1006 1000 0000		20,000,00		4 007 00
100105	Address:	Cont	000 10964000.0000 District: Area: ject Address: 25003 WAR tractor Name: tion Purpose: SEPTIC SYS		20,000.00 Zone: Expiry Date:	: 03-Apr-20	
	Legals:	o o noti do					
180223	Address:	Cont	000 03486600.0000 District: Area: ject Address: 22 SUNNID/ tractor Name:		30,000.00 Zone: Expiry Date:	:	1,087.00 019
	Legals:	Construct	tion Purpose: NEW SEPTI	C SYSTEM			
180243	Address:	23-Apr-2018	000 01531000.0000 District: Area: ject Address: 7721 SMIT⊢		20,000.00 Zone Expiry Date		1,087.00 019
	Legals:	Cont	iractor Name: tion Purpose: NEW SEPTI			t)	
No. of	For This Run: SEPTIC SYSTEM Listed : onstruction Value : ees :		7 160,000.00 7,593.00 Page 43 of 48				

	RATION OF THE TOWN OF GI		\mathbf{D}	BP5020 Date :	May 03, 2018	Page : Time :	11 9:40 am
DEMOL	LITION						
-	All All All All All All ode: All e: [01 Apr 2018] To [30 Apr 2014 d Date: All	8]	Block : Section : Town : District Lot : Zone : Permit Status Print Permit w Print Name ar	// No Inspe	ections Since : s : No (Hid	de Owner's	s Phone #)
	o. Owner Name		coll No.		Project Value		Fee
180135	Address:	10-Apr-2018 0	00 14136600.0000 District: Area:		40,000.00 Zone: Expiry Date:		570.00
	Legals:	Contrac	t Address: 285 PASADI stor Name: n Purpose: DEMOLISH B		HOUSE AND SH	łED	
180211	Address:	Projec	00 03486600.0000 District: Area: t Address: 22 SUNNID/ tor Name:	ALE BLVD	15,000.00 Zone: Expiry Date:		518.00 019
	Legals:	Construction	Purpose: DEMOLITION UNDER 10M		LE FAMILY DW	ELLING AI	ND SHED
180267	Address:	Projec Contrac	00 14324800.0000 District: Area: t Address: 233 GLENW tor Name:			: 12-Apr-20	
	Legals:	Constructior	ACCESSOR			E 53M2 AN	ID OTHER
No. of	For This Run: DEMOLITION Listed : Construction Value : rees :		3 65,000.00 1,212.00				

	on OF THE TOWN OF GEORG rmit Listing				BP5020 Date :	May 03, 2018	Page : Time :	12 9:40 am
ASSEMBLY	OCCUPANCY - ALTERA	TION 📁						
Permit Type :	All		1-	Block :	All			
Permit No. :	All			Section :	Ali			
District :	All			Town :	All			
Area :	All			District Lot :	All			
Plan :	All			Zone :	All			
Lot :	All			Permit Status	: All			
Project Code :	All			Print Permit w	/ No Insp	ections Since :		
Issue Date :	[01 Apr 2018] To [30 Apr 2018]			Print Name ar			de Owner	s Phone #)
Completed Date	: All							
Permit No. Ow	ner Name	Issue Date	Roll No.			Project Value)	Fee
180278		13-Apr-2018	000 09606	6400.0000		2,000.00)	207.00
Addr	'ess:	·	Distric	et:		Zone	:	
			Are	a:		Expiry Date	: 13-Apr-2	2019
		Pro	ject Addres	s: 221 LAKE D	RN		·	
		Cont	ractor Nam	e:				
		Construct	ion Purpos	e: RENOVATIO	NS REF	PAIR VEHICLE IN	/IPACT D/	AMAGE
Leg	gals:							
						1 1 1 1 1	1-	
Summary For Th								
	IBLY OCCUPANCY - ALTERATION Li	sted :		1				
Total Constru	ction Value :			2,000.00				
Total Fees :				207.00				

Page 45 of 48

CORPORATION OF THE TOWN OF GEORG Building Permit Listing			BP5020 Date :	May 03, 2018	Page : Time :	13 9:40 am
COMMERCIAL OCCUPANCY - ALTERATION						
Permit Type : All		Block :	All			
Permit No. : All		Section :	All			
District : All		Town :	All			
Area : All		District Lot :	All			
Plan : All		Zone :	All			
Lot : All		Permit Status	: All			
Project Code : All		Print Permit w	/ No Insp	ections Since :		
Issue Date : [01 Apr 2018] To [30 Apr 2018]		Print Name an	d Addres	s: No (Hi	de Owner's	s Phone #)
Completed Date : All						
Permit No. Owner Name	Issue Date	Roll No.		Project Value	e	Fee
180085	09-Apr-2018	000 14709400.0000		20,000.00	о С	268.80
Address:		District:		Zone		
		District.		20116	•	
		Area:		Expiry Date	-	019
	Pro		ALE DRI\	Expiry Date	-	019
		Area:	ALE DRIV	Expiry Date	-	019
	Cont	Area: ject Address: 236 DOVED/		Expiry Date /E	: 09-Apr-2	
Legals:	Cont	Area: ject Address: 236 DOVED/ ractor Name:		Expiry Date /E	: 09-Apr-2	
Legals:	Cont	Area: ject Address: 236 DOVED/ ractor Name:		Expiry Date /E	: 09-Apr-2	
	Cont Construct	Area: ject Address: 236 DOVED/ ractor Name: ion Purpose: INTERIOR RI		Expiry Date /E ON FOR A RETA	: 09-Apr-2 NL STORE	
Legals: 180164	Cont Construct	Area: ject Address: 236 DOVED/ ractor Name: ion Purpose: INTERIOR RI		Expiry Date /E ON FOR A RETA 5,000.00	: 09-Apr-2 NL STORE	311.00
Legals: 180164	Cont Construct 23-Apr-2018	Area: ject Address: 236 DOVED/ ractor Name: ion Purpose: INTERIOR RI 000 10687000,0000 District:	ENOVATI	Expiry Date /E ON FOR A RETA 5,000.00 Zone	: 09-Apr-2 NL STORE	311.00
Legals: 180164	Cont Construct 23-Apr-2018 Pro	Area: ject Address: 236 DOVED/ ractor Name: ion Purpose: INTERIOR RI 000 10687000,0000 District: Area:	ENOVATI	Expiry Date /E ON FOR A RETA 5,000.00 Zone	: 09-Apr-2 NL STORE	311.00
Legals: 180164	Cont Construct 23-Apr-2018 Pro Cont	Area: ject Address: 236 DOVED/ ractor Name: ion Purpose: INTERIOR RI 000 10687000,0000 District: Area: ject Address: 24190 KENN	ENOVATI IEDY RD	Expiry Date /E ON FOR A RETA 5,000.00 Zone Expiry Date	: 09-Apr-2 NL STORE	311.00

CORPORATION OF THE TOWN OF GE Building Permit Listing		BP5020 Date : May 03, 2018	Page : 14 Time : 9:40 am
SIGN / ATTACHMENT			
Permit Type : All	Block :	All	
Permit No. : All	Section :	All	
District : All	Town :	All	
Area : All	District Lot	: All	
Plan : All	Zone :	All	
	Permit Stat	us: All	
Lot : All	I ennic otat		
Lot : All Project Code : All			
	Print Permi	it w/ No Inspections Since :	le Owner's Phone #)
Project Code : All	Print Permi	it w/ No Inspections Since :	le Owner's Phone #)
Project Code : All Issue Date : [01 Apr 2018] To [30 Apr 2018]	Print Permi	it w/ No Inspections Since :	
Project Code : All Issue Date : [01 Apr 2018] To [30 Apr 2018] Completed Date : All	Print Permi Print Name Issue Date Roll No.	it w/ No Inspections Since : and Address : No (Hid Project Value	Fee
Project Code : All Issue Date : [01 Apr 2018] To [30 Apr 2018] Completed Date : All Permit No. Owner Name	Print Permi Print Name Issue Date Roll No.	it w/ No Inspections Since : and Address : No (Hid	Fee 362.00
Project Code : All Issue Date : [01 Apr 2018] To [30 Apr 2018] Completed Date : All Permit No. Owner Name 180234	Print Permi Print Name Issue Date Roll No. 27-Apr-2018 000 03207000.0000	it w/ No Inspections Since : and Address : No (Hid Project Value 30,000.00 Zone:	Fee 362.00
Project Code : All Issue Date : [01 Apr 2018] To [30 Apr 2018] Completed Date : All Permit No. Owner Name 180234	Print Permi Print Name Issue Date Roll No. 27-Apr-2018 000 03207000.0000 District:	it w/ No Inspections Since : and Address : No (Hid Project Value 30,000.00 Zone: Expiry Date:	Fee 362.00
Project Code : All Issue Date : [01 Apr 2018] To [30 Apr 2018] Completed Date : All Permit No. Owner Name 180234	Print Permi Print Name Issue Date Roll No. 27-Apr-2018 000 03207000.0000 District: Area:	it w/ No Inspections Since : and Address : No (Hid Project Value 30,000.00 Zone: Expiry Date:	Fee 362.00
Project Code : All Issue Date : [01 Apr 2018] To [30 Apr 2018] Completed Date : All Permit No. Owner Name 180234	Print Permi Print Name Issue Date Roll No. 27-Apr-2018 000 03207000.0000 District: Area: Project Address: 5741 BLA Contractor Name:	it w/ No Inspections Since : and Address : No (Hid Project Value 30,000.00 Zone: Expiry Date: ACK RIVER RD	Fee 362.00
Project Code : All Issue Date : [01 Apr 2018] To [30 Apr 2018] Completed Date : All Permit No. Owner Name 180234	Print Permi Print Name Issue Date Roll No. 27-Apr-2018 000 03207000.0000 District: Area: Project Address: 5741 BLA	it w/ No Inspections Since : and Address : No (Hid Project Value 30,000.00 Zone: Expiry Date: ACK RIVER RD	Fee 362.00

No. of SIGN / ATTACHMENT Listed : Total Construction Value : Total Fees :

1 30,000.00 362.00

1

Block : All
Section : All
Town : All
District Lot : All
Zone : All
Permit Status : All
Print Permit w/ No Inspections Since : Print Name and Address : No (Hide Owner's Phone #
Print Permit w/ No Inspections Since :
Print Permit w/ No Inspections Since :
Print Permit w/ No Inspections Since : Print Name and Address : No (Hide Owner's Phone #
Print Permit w/ No Inspections Since : Print Name and Address : No (Hide Owner's Phone # Roll No. Project Value
Print Permit w/ No Inspections Since : Print Name and Address : No (Hide Owner's Phone # Roll No. Project Value F 000 09629900.0000 32,000.00 124 District: Zone: 2000
Print Permit w/ No Inspections Since : Print Name and Address : No (Hide Owner's Phone # Roll No. Project Value F 000 09629900.0000 32,000.00 124 District: Zone: 2000
Print Permit w/ No Inspections Since : Print Name and Address : No (Hide Owner's Phone # Roll No. Project Value F 000 09629900.0000 32,000.00 124 District: Zone: Area: Expiry Date: 27-Apr-2019
Print Permit w/ No Inspections Since : Print Name and Address : No (Hide Owner's Phone # Roll No. Project Value F 000 09629900.0000 32,000.00 124 District: Zone: Area: Expiry Date: 27-Apr-2019 ject Address: 51 FERNCROFT DR Project Value Project Value

No. of DESIGNATED STRU Total Construction Value : Total Fees :

32,000.00 124.00

