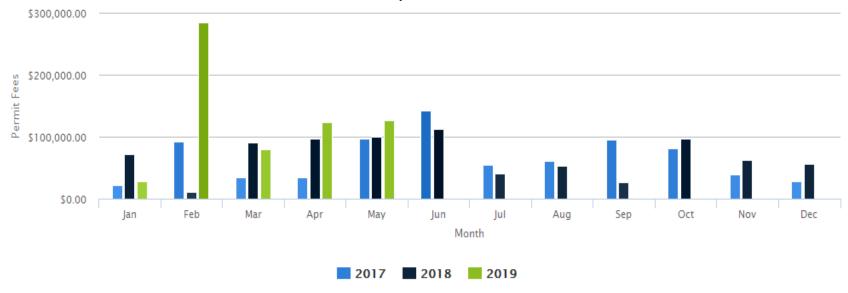
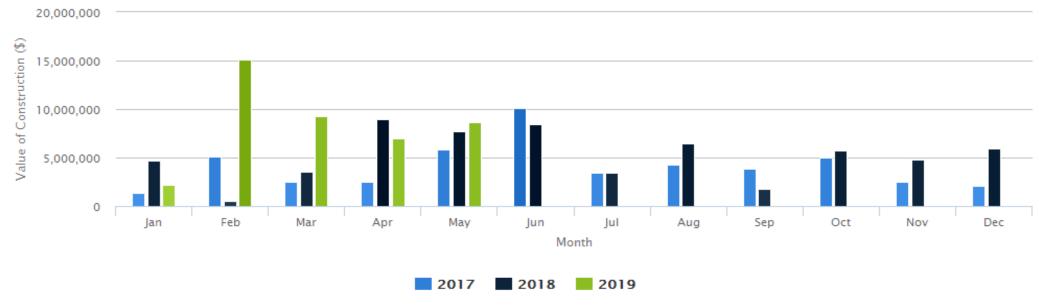
# Town of Georgina - Building Report Permit Fees Collected for Issued Permits by Month



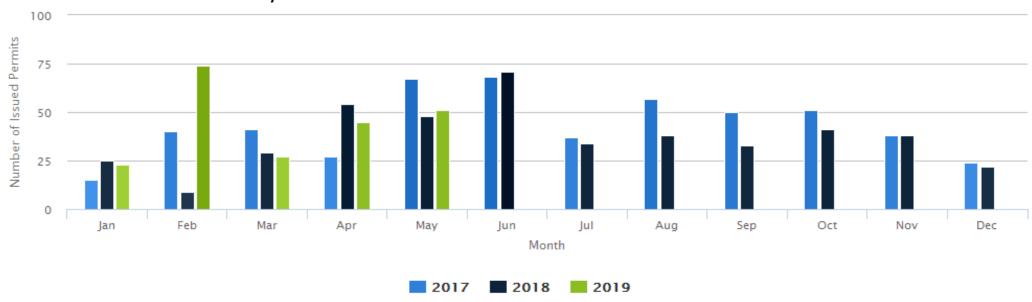
Date	Jan	Feb	Mar	Apr	May	Jun	Jul	Aug	Sep	Oct	Nov	Dec	Total
2017	\$21,851.23	\$92,908.24	\$33,630.64	\$34,846.56	\$96,191.12	\$141,472.62	\$54,539.18	\$61,503.76	\$95,283.04	\$81,111.81	\$39,277.08	\$27,945.46	\$780,560.74
2018	\$72,321.49	\$11,627.63	\$91,115.75	\$96,883.26	\$100,709.56	\$113,062.31	\$41,030.34	\$52,745.86	\$27,037.32	\$96,773.71	\$62,068.22	\$55,708.21	\$821,083.66
2019	\$28,109.10	\$284,876.77	\$79,127.00	\$123,320.25	\$125,859.63	\$0.00	\$0.00	\$0.00	\$0.00	\$0.00	\$0.00	\$0.00	\$641,292.75

# Town of Georgina - Building Report Construction Value of Issued Permits by Month



Date	Jan	Feb	Mar	Apr	May	Jun	Jul	Aug	Sep	Oct	Nov	Dec	Total
2017	\$1,368,000.00	\$5,117,150.00	\$2,479,000.00	\$2,486,000.00	\$5,882,566.00	\$10,152,750.00	\$3,397,300.00	\$4,304,900.00	\$3,900,100.00	\$4,994,590.00	\$2,506,500.00	\$2,077,425.50	\$48,666,281.50
2018	\$4,649,700.00	\$566,000.00	\$3,589,600.00	\$8,928,500.00	\$7,672,300.00	\$8,450,276.00	\$3,466,081.00	\$6,441,945.00	\$1,761,000.00	\$5,733,500.00	\$4,775,700.00	\$5,926,000.00	\$61,960,602.00
2019	\$2,217,388.00	\$15,155,205.00	\$9,298,919.00	\$6,992,493.00	\$8,615,800.00	\$0.00	\$0.00	\$0.00	\$0.00	\$0.00	\$0.00	\$0.00	\$42,279,805.00

# Number of Issued Permits by Month



Type of Building	2017 · Jan	2017 · Feb	2017 · Mar	2017 - Apr	2017 · May	2017 Jun	2017 · Jul	2017 - Aug	2017 · Sep	2017 ·	2017 · Nov	2017 - Dec			2018 · : Mar						2018 - Sep		2018 2 Nov	018 - : Dec	2019 · Jan	2019 · Feb	2019 · Mar	2019 - Apr	2019 · Mav
ASSEMBLY OCCUPANCY - ALTERATION	0	0	0	1	3	1	0	0	1	0	1	1	1	0	1	1	1	2	0	1	0	1	0	0	0	0	0	2	1
ASSEMBLY OCCUPANCY - NEW & ADDITION	0	0	1	0	0	0	0	1	0	0	0	0	1	0	0	0	0	2	1	0	0	0	0	0	0	0	1	0	0
CHANGE OF USE	0	0	0	0	2	0	0	1	0	0	1	0	0	0	0	0	0	0	0	0	1	1	3	1	1	0	0	0	0
COMMERCIAL OCCUPANCY - ALTERATION	2	4	1	2	4	0	2	3	1	3	1	1	1	1	2	2	1	1	0	1	1	3	1	0	3	0	1	2	0
COMMERCIAL OCCUPANCY - NEW & ADDITION	0	0	0	0	0	0	0	0	0	0	0	0	0	0	0	0	0	0	1	1	0	0	0	0	0	0	0	0	0
DESIGNATED STRUCTURE	0	0	0	0	0	0	0	0	0	0	0	0	1	0	0	1	0	0	0	0	0	0	0	0	0	0	0	0	0
FARM BUILDING	0	0	0	0	1	0	0	3	1	2	2	0	0	0	0	0	1	0	0	1	0	1	0	0	0	1	0	0	1
HOUSE - ACCESSORY BUILDING	1	4	4	2	6	4	5	5	7	8	5	2	2	0	3	6	7	16	4	5	7	7	8	7	1	1	1	6	10
HOUSE - ALTERATIONS	2	6	10	5	6	7	3	10	8	16	7	3	3	3	3	10	4	3	4	6	6	6	9	3	5	3	5	0	7
HOUSE - DECK	1	0	2	5	9	13	11	4	11	3	2	1	0	0	1	9	5	11	6	7	7	6	1	0	0	3	1	4	4
HOUSE - NEW & ADDITIONS	5	19	7	6	18	30	14	8	12	13	10	6	7	2	7	17	23	23	9	8	6	9	12	4	7	60	13	28	19
HVAC	0	0	0	0	0	0	0	0	1	0	0	0	0	0	0	0	0	0	1	0	0	0	0	0	0	0	0	0	0
INDUSTRIAL OCCUPANCY - ALTERATION	0	0	0	1	0	0	0	0	0	0	0	0	0	0	0	0	0	0	0	0	0	0	0	0	0	0	0	0	0
INDUSTRIAL OCCUPANCY - NEW & ADDITION	0	0	0	0	0	2	0	0	1	1	0	0	0	0	0	0	0	0	0	0	0	1	0	0	1	1	1	0	2
INSTITUTIONAL/GOV'T - ALTERATION	0	0	3	1	1	0	0	0	0	0	0	0	0	0	0	0	0	1	0	0	0	1	1	1	0	0	0	0	0
INSTITUTIONAL/GOV'T - NEW & ADDITION	0	0	0	0	0	0	0	0	0	0	0	0	0	0	0	0	0	0	0	1	0	0	0	1	0	0	2	0	0
MULTI RESIDENTIAL - ALTERATIONS	0	2	1	1	1	1	0	8	0	0	0	0	0	0	0	0	0	0	0	0	0	0	1	0	0	2	0	0	0
OLD PERMIT	0	0	0	0	0	1	0	0	0	0	0	0	0	0	0	0	0	0	1	0	0	0	0	0	0	0	0	0	0
PLUMBING	1	2	2	2	3	2	0	1	0	1	2	1	0	0	2	0	1	1	4	0	1	2	1	1	2	0	0	1	1
SALES MODEL HOME	0	0	0	0	0	0	0	0	0	0	0	0	0	0	0	0	0	0	0	0	0	0	0	3	0	0	0	0	0
SEPTIC SYSTEM	2	3	4	1	13	5	1	8	4	3	4	2	3	3	3	7	4	7	3	4	4	3	0	1	2	3	2	2	6
SIGN / ATTACHMENT	1	0	6	0	0	1	0	2	2	1	3	7	5	0	7	1	1	0	0	1	0	0	1	0	1	0	0	0	0
TEMPORARY BUILDING	0	0	0	0	0	1	1	3	1	0	0	0	1	0	0	0	0	4	0	2	0	0	0	0	0	0	0	0	0
	15	40	41	27	67	68	37	57	50	51	38	24	25	9	29	54	48	71	34	38	33	41	38	22	23	74	27	45	51

#### **HOUSE - NEW & ADDITIONS**

Owner Name

[105] To [999] Permit Type:

Permit No.: ΑII

District: All Area: All Plan: ΑII

Lot: ΑII **Project Code:** Αli

Issue Date:

Permit No.

Completed Date: All

[01 May 2019] To [31 May 2019]

Block: Section:

All All ΑII

Town: District Lot: Zone:

Permit Status : All

Print Permit w/ No Inspections Since :

ΑII

ΑII

BP5020

Date:

Print Name and Address:

No (Hide Owner's Phone #)

Page:

Time:

1

12:29 pm

180044

Address:

16-May-2019 000 13422700.0000 **District:** 

Roll No.

300,000.00 Zone:

Project Value

Jun 03, 2019

5,419.71

Fee

Area:

Expiry Date: 15-May-2020

Project Address: 807 MONTSELL AVE

**Contractor Name:** 

Construction Purpose: SINGLE FAMILY DWELLING

Legals:

190049 Address:

**Issue Date** 

16-May-2019 000 11830000.0000

500,000.00 District: Zone: 5,904.98

Агеа: Expiry Date: 15-May-2020 Project Address: 5070 OLD HOMESTEAD RD

**Contractor Name:** 

Construction Purpose: NEW SFD

Legals:

190133 Address:

27-May-2019 000 14285001.0000 District:

247,700.00

4,784.60

Area:

Zone: Expiry Date: 26-May-2020

Project Address: 12 LOT 156 CLEAR SPRING AVE

Contractor Name: LANCASTER HOMES

Construction Purpose: SINGLE FAMILY DWELLING -- MODEL 4001 (C) WITHOUT

DECK

190134

Address:

Address:

27-May-2019 000 14285001,0000

211,800.00 Zone: 4,252.70

District: Area:

Project Address: 34 LOT 222 TERRELL AVE

Contractor Name: LANCASTER HOMES

Construction Purpose: SINGLE FAMILY DWELLING -- MODEL 3604 (C) WITHOUT

DECK

Legals: Plan: 65M-4629 Lot: 222

Legals: Plan: 65M-4629 Lot: 223

Legals: Plan: 65M-4629 Lot: 156

27-May-2019 000 14285001.0000 District:

212,700.00 Zone: 4.251.35

Area:

Expiry Date: 26-May-2020

Expiry Date: 26-May-2020

Project Address: 36 LOT 223 TERRELL AVE

Contractor Name: LANCASTER HOMES

Construction Purpose: SINGLE FAMILY DWELLING MODEL 3604 (B) WITHOUT

DECK

190139

190135

Address:

15-May-2019 000 14285001.0000

298,100.00

5,417.75

District:

Area:

Zone:

Expiry Date: 14-May-2020

Project Address: 1 LOT 260 CONCHITA STREET

Contractor Name: LANCASTER HOMES

Construction Purpose: SINGLE FAMILY DWELLING WITHOUT DECK

Legals: Plan: 65M-4629 Lot: 260

190159 Address:

02-May-2019 000 14416200.0000

250,000.00

4,436.05

District: Area: Zone:

Expiry Date: 01-May-2020

Project Address: 226 BAYVIEW AVE

**Contractor Name:** 

Construction Purpose: SINGLE FAMILY DWELLING

Legals:

#### **HOUSE - NEW & ADDITIONS**

All

[105] To [999] Permit Type :

Permit No.: All District: ΑII Area: ΑII Plan: All Lot: ΑII

Project Code:

Issue Date: [01 May 2019] To [31 May 2019] Block: ΑII Section: ΑII Town: ΑII **District Lot:** All Zone: ΑII

Permit Status:

Project Address: 60 (BLK299-5) HASKINS CRES

Contractor Name: LANCASTER HOMES

Αll Print Permit w/ No Inspections Since:

BP5020

Jun 03, 2019

Date:

Print Name and Address:

(Hide Owner's Phone #)

Page:

Time:

2

12:29 pm

No Completed Date: All Permit No. Owner Name Issue Date Roll No. **Project Value** Fee 190169 000 04450200.0000 22-May-2019 1,000,000.00 6,927.70 Address: District: Zone: Area: Expiry Date: 21-May-2020 Project Address: 716 DUCLOS POINT RD Contractor Name: Construction Purpose: SINGLE FAMILY DWELLING Legals: 190189 06-May-2019 000 14295010.0000 5.000.00 127.00 Address: District: Zone: Area: Expiry Date: 05-May-2020 Project Address: 5 REDDENHURST CRES **Contractor Name:** Construction Purpose: ENCLOSE PORCH Legals: 190197 27-May-2019 000 14285001.0000 185.000:00 3,572.30 Address: District: Zone: Area: Expiry Date: 26-May-2020 Project Address: 52 (BK299-1) HASKINS COURT Contractor Name: LANCASTER HOMES Construction Purpose: TOWNHOUSE DWELLING WITHOUT DECK Legals: Plan: 65M-4629 Block: 299 190198 27-May-2019 000 14285001.0000 175,000.00 3,251.00 Address: District: Zone: Area: Expiry Date: 26-May-2020 Project Address: 54 (BK299-2) HASKINS CRESCENT Contractor Name: LANCASTER HOMES Construction Purpose: TOWNHOUSE DWELLING WITHOUT DECK Legals: Plan: 65M-4629 Lot: UN-2 Block: 299 190199 27-May-2019 000 14285001,0000 172,000.00 2,909.45 Address: District: Zone: Area: Expiry Date: 26-May-2020 Project Address: 56 (BLK299-3) HASKINS CRES Contractor Name: LANCASTER HOMES Construction Purpose: TOWNHOUSE DWELLING WITHOUT DECK Legals: Plan: 65M-4629 Lot: UN-3 Block: 299 190200 27-May-2019 000 14285001.0000 175,000.00 2,909.45 Address: District: Zone: Area: Expiry Date: 26-May-2020 Project Address: 58 (BLK299-4) HASKINS CRES Contractor Name: LANCASTER HOMES Construction Purpose: TOWNHOUSE DWELLING WITHOUT DECK Legals: Plan: 65M-4629 Lot: UN-4 Block: 299 190201 27-May-2019 000 14285001.0000 175,000.00 3,251.00 Address: District: Zone: Area: Expiry Date: 26-May-2020

Construction Purpose: TOWNHOUSE DWELLING WITHOUT DECK Legals: Plan: 65M-4629 Lot: UN 5 Block: 299

#### **HOUSE - NEW & ADDITIONS**

Permit Type:

Permit No.:

ΑII

District:

ΑII Αll

ΑII

Area: Plan: Lot:

ΑII ΑII

Project Code:

Issue Date:

[01 May 2019] To [31 May 2019] Completed Date: All

[105] To [999]

Block : Section: ΑII ΑII

ΑII

ΑII

BP5020

Date:

Town: **District Lot:** Zone:

Αll Permit Status: All

Print Permit w/ No Inspections Since:

Print Name and Address:

No (Hide Owner's Phone #)

Page:

Time:

3

12:29 pm

Permit No. Owner Name 190203

27-May-2019

Issue Date

Roll No.

000 14285001.0000

185,000.00

**Project Value** 

Jun 03, 2019

3,515.60

Fee

Address:

District:

Zone:

Агеа:

Expiry Date: 26-May-2020

Project Address: 62 HASKINS CRES Contractor Name: LANCASTER HOMES

Construction Purpose: TOWNHOUSE DWELILNG WITHOUT DECK

Legals: Plan: 65M-4629 Lot: UN-6 Block: 299

190255

14-May-2019 000 09387700.0000

60,000.00

843.75

Address:

Legals: Plan: 65M-4629 Lot: 180

District:

Zone:

Area:

Expiry Date: 13-May-2020

Project Address: 82 LAKE DR N

**Contractor Name:** 

Construction Purpose: ADDITION TO ATTACHED GARAGE

Legals:

190275

Address:

16-May-2019 000 14285001,0000

District:

201.500.00 Zone:

4,194.80

Area:

Expiry Date: 15-May-2020 Project Address: 24 KINGKNOLL CRESENT

Contractor Name:

Construction Purpose: CONDITIONAL PERMIT FOUNDATION ONLY

36-1 B WOD

190326

Address:

22-May-2019 000 14486000.0000

400,000.00

4,432.25

District:

Area:

Zone:

Expiry Date: 21-May-2020

Project Address: 42 RIVERGLEN DR

**Contractor Name:** 

Construction Purpose: NEW SINGLE FAMILY DWELLING (I UNIT)

Legals:

190342 Address: 30-May-2019 000 03200791.0000

3,500.00

124.00

District:

Area:

Zone:

Expiry Date: 29-May-2020

Project Address: 38 PROSSER CRES

**Contractor Name:** 

Construction Purpose: NEW DECK REAR YARD

Legals:

Summary For This Run:

Total Fees:

No. of HOUSE - NEW & ADDITIONS Listed:

19

4,757,300.00

**Total Construction Value:** 

70,525.44

# **CORPORATION OF THE TOWN OF GEORGINA**

# **Building Permit Listing**

#### **HOUSE - ALTERATIONS**

Permit Type :

[105] To [999]

Permit No. : District :

ΑII All

Area: Plan:

Lot:

All ΑII

ΑII

Αll

**Project Code:** 

Issue Date:

[01 May 2019] To [31 May 2019]

BP5020 Date: Jun 03, 2019

Page: 4 Time:

12:29 pm

Block: All Section: ΑII Town: Αli District Lot: ΑII Zone: ΑII Permit Status : ΑII

Print Permit w/ No Inspections Since:

Print Name and Address:

Νo (Hide Owner's Phone #)

Permit No.	Owner Name	Issue Date	Roll No.	Project Value	Fee
181176		16-May-2019	000 14220400.0000	3,000.00	311.00
	Address:		District:	Zone:	
			Area:	Expiry Date: 15-Ma	y-2020
		Proj	ect Address: 17 ROBERT ST	• •	•
			ractor Name:		
	Legals:	Constructi	on Purpose: CONVERT EXISTING DECK WITH STAIRS	G BALCONY TO BIGGER S TO THE REAR YARD	COVERD
190190		14-May-2019	000 13062100.0000	105,000.00	932.00
	Address:		District:	Zone:	302.00
			Area:	Expiry Date: 13-Ma	v 2020
		Proi	ect Address: 828 CRESCENT BE		y-2020
			ractor Name:	AOTTE	
			on Purpose: INTERIOR RENOVA	TION DEMOVE AND DE	DIACE
	Legals:	Jonati dell	WALLS, NEW DECK		PLACE
190208		14-May-2019	000 09629332.0000	35,000.00	1,574.40
	Address:		District:	Zone:	
			Area:	Expiry Date: 13-Ma	y-2020
		Proj	ect Address: 20 HIGHCASTLE AV	/E	•
		Conti	actor Name:		
	Legals:	Constructi	on Purpose: LEGALIZE INTERIOR ACCESSORY APAR		EATE
190289		22-May-2019	000 03429200.0000	15.000.00	1,476.00
	Address:	a,	District:	Zone:	1,470.00
			Area:	Expiry Date: 21-Ma	v-2020
		Proi	ect Address: 49 SANDRA DR	Expiry Date: 21-ivia	y-2020
			actor Name:		
			on Purpose: LEGALIZE FINISHED	BASEMENT	
	Legals:		- I - I - I - I - I - I - I - I - I - I	- HARRY - HARRY	
190328		17-May-2019	000 04328600.0000	25,000.00	127.00
	Address:		District:	Zone:	
			Area:	Expiry Date: 16-Ma	y-2020
		Proj	ect Address: 33 LYALL LANE		
			actor Name:		
	Legals:	Constructi	on Purpose: NEW BF BATHROOM NEW WALL INSTALL		OORS AND
190331		14-May-2019	000 12227642.0000	40,000.00	541.20
	Address:		District:	Zone:	
			Area:	Expiry Date: 13-Ma	v-2020
		Proj	ect Address: 7 WOLFORD CRT	, ,	,
		· ·	actor Name:		
			on Purpose: CONVERT ATTACHE	D GARAGE TO LIVING S	PACE
	Legals:		•		
	- 5	* * * * * * * * * * * * * * * * * * *			
90351		17-May-2019		50,000.00	156.95
	Address:		District:	Zone:	
			Area:	Expiry Date: 16-Ma	y-2020
			not Address, 222 NIDA DD		

Summary For This Run:

No. of HOUSE - ALTERATIONS Listed :

Total Fees:

**Total Construction Value:** 

Legals:

**DWELLING** 

Construction Purpose: INTERIOR RENOVATIONS WITHIN SINGLE UNIT

273,000.00 5,118.55

Project Address: 232 NIDA DR

**Contractor Name:** 

#### **HOUSE - ACCESSORY BUILDING**

[105] To [999] Permit Type : Permit No.: ΑII

District: ΑII Area: All ΑII

Plan: Lot: ΑII **Project Code:** All

Issue Date :

[01 May 2019] To [31 May 2019]

**BP5020** 5 Page: Date: Jun 03, 2019 Time: 12:29 pm

Block: ΑII Section: ΑII Town: ΑII

**District Lot:** Αll Zone: ΑII Permit Status: ΑII

Print Permit w/ No Inspections Since:

Print Name and Address: Nο

(Hide Owner's Phone #)

Completed Date: All Permit No. Owner Name **Issue Date** Roll No. **Project Value** Fee 181105 22-May-2019 000 12287100,0000 250,000.00 311.00 Address: District: Zone: Area: Expiry Date: 21-May-2020 Project Address: 7 WEDGEWOOD MEWS **Contractor Name:** Construction Purpose: BUILD NEW DETACHED 3 BAY GARAGE Legals: 190048 22-May-2019 000 11830000.0000 60,000.00 311.00 Address: District: Zone: Area: Expiry Date: 21-May-2020 Project Address: 5070 OLD HOMESTEAD RD Contractor Name:

Construction Purpose: DETACHED GARAGE

Legals:

190119 Address:

22-May-2019 000 14442200.0000

District: Area:

Project Address: 215 WILLOW DR

Contractor Name: Construction Purpose: NEW BOAT HOUSE

Legals:

190170

Address:

22-May-2019 000 04450200.0000 District:

Area:

20,000.00 Zone:

Expiry Date: 21-May-2020

Expiry Date: 13-May-2020

Project Address: 716 DUCLOS POINT RD **Contractor Name:** 

Construction Purpose: BOATHOUSE

Legals: 190231

Address:

14-May-2019 000 04376501.0000 District:

Агеа:

25,000.00 Zone:

15,000.00

Zone:

Expiry Date: 21-May-2020

317.00

824.20

317.00

Project Address: 7690 BLACK RIVER RD

**Contractor Name:** 

Construction Purpose: BOATHOUSE

Legals:

190234 Address:

06-May-2019 000 11836000.0000 District:

7,000.00 Zone: Expiry Date: 05-May-2020

Area: Project Address: 5322 OLD HOMESTEAD RD

Contractor Name:

Construction Purpose: ADDITION TO DETACHED GARAGE, ROOF OVER ENTIRE

BUILDING

190303

Address:

Legals:

27-May-2019 000 06295900:0000

District:

70,000.00 Zone:

317.00

317.00

Area:

Expiry Date: 26-May-2020

Project Address: 25 RIVERSIDE DR

Contractor Name:

Construction Purpose: DETACHED GARAGE FOR PERSONAL STORAGE

Legals:

#### **HOUSE - ACCESSORY BUILDING**

Permit Type : [105] To [999] Permit No.: ΑII

District: Αll Area: ΑII Plan: ΑII Lot:

ΑII **Project Code:** ΑII

[01 May 2019] To [31 May 2019] Issue Date :

Completed Date: All Permit No. Owner Name

**BP5020** Date: Jun 03, 2019

Page: Time:

6 12:29 pm

Block: ΑII Section: All Town: ΑII District Lot: All Zone: ΑII ΑII Permit Status:

Print Permit w/ No Inspections Since:

Print Name and Address:

No (Hide Owner's Phone #)

190308 27-May-2019 000 09647600.0000 Address:

Issue Date

District:

Zone:

Area: Expiry Date: 26-May-2020

Project Address: 45 HIGHFIELD CRES

**Contractor Name:** 

Roll No.

Construction Purpose: LEGALIZE POOLSIDE PAVILLION

Legals:

190322 Address: 29-May-2019 000 01048200.0000

District:

50,000.00 Zone:

**Project Value** 

25,000.00

317.00

Fee

317.00

Area:

Expiry Date: 28-May-2020

Project Address: 6958 RAVENSHOE RD

**Contractor Name:** 

Construction Purpose: NEW GARAGE FOR PERSONAL USE

Legals:

190343 Address: 30-May-2019 000 14101100.0000

20,000.00 Zone:

317.00

District:

Area:

Expiry Date: 29-May-2020

Project Address: 280 ANNSHIELA DR

**Contractor Name:** 

Construction Purpose: GARDEN SHED

Legals:

Summary For This Run:

No. of HOUSE - ACCESSORY BUILDING Listed :

**Total Construction Value: Total Fees:** 

10

542,000.00

3,665.20

#### **HOUSE - DECK**

Permit Type :

[105] To [999] Permit No. : All

District: ΑII Area: ΑII Plan: ΑII

Lot: ΑII **Project Code:** ΑII

Issue Date : [01 May 2019] To [31 May 2019]

Completed Date: All

Address:

190125

Block: ΑII

Section: ΑII Town: Αll District Lot: Αll Zone: Αli

Permit Status: ΑII

Print Permit w/ No Inspections Since:

**BP5020** 

Date:

Print Name and Address: No (Hide Owner's Phone #)

Jun 03, 2019

7

12:29 pm

317.00

Page:

Time:

Permit No. Owner Name Issue Date Roll No. **Project Value** Fee 07-May-2019 000 12804300.0000 60,000.00 317.00 Address: Zone:

District:

Area: Expiry Date: 06-May-2020

Project Address: 107 LAKE DR E

**Contractor Name:** 

Construction Purpose: FRONT AND REAR DECK

Legals: 190165

09-May-2019 000 12815600.0000 10,000.00

District: Zone:

> Агеа: Expiry Date: 08-May-2020 Project Address: 3 LAKE DR E

**Contractor Name:** 

Construction Purpose: DECK

Legals: 190216

07-May-2019 000 09390321.0000 8,000.00 317.00 Address:

District: Zone:

Area: Expiry Date: 06-May-2020 Project Address: 21 DAVEY POINT CIR

**Contractor Name:** 

Construction Purpose: NEW 2ND FLOOR DECK

Legals:

30-May-2019 000 14321800.0000 3,500.00 317.00 Address:

District: Zone:

Area: Expiry Date: 29-May-2020

Project Address: 285 GLENWOODS AVE

**Contractor Name:** 

Construction Purpose: 8x16 FRONT DECK

Legals:

190333

Summary For This Run:

No. of HOUSE - DECK Listed

**Total Construction Value:** 

81,500.00 Total Fees:

1,268.00

#### **POOL ENCLOSURE**

Permit Type :

[105] To [999]

Permit No.: District:

ΑII

Area: Plan: All ΑII

Lot: Project Code: ΑII ΑII

Issue Date :

[01 May 2019] To [31 May 2019] Completed Date: All

BP5020 Date:

Jun 03, 2019

Page: 8 Time:

12:29 pm

Block: All Section: ΑII Town: ΑII

District Lot: ΑII Zone: Αli Permit Status: Αli

Print Permit w/ No Inspections Since:

Print Name and Address: No

(Hide Owner's Phone #)

Permit No.	Owner Name	Issue Date	Roll No.	Project Value	Fee
180983		22-May-2019	000 07000300.0000	50,000.00	150.00
	Address:		District:	Zone:	
			Area:	Expiry Date: 21-May	-2020
		Proj	ect Address: 10 RIVER ST		
		Cont	ractor Name:		
		Construct	ion Purpose: POOL ENCLOS	JRE INGROUND POOL	
	Legals:				
190224		16-May-2019	000 04376501,0000	25,000.00	150.00
	Address:	•	District:	Zone:	
			Area:	Expiry Date: 15-May	-2020

Project Address: 7690 BLACK RIVER RD

**Contractor Name:** 

Construction Purpose: IN-GROUND POOL

Legals:

190227 Address:

09-May-2019 000 14290774,0000

45,000.00 Zone:

Expiry Date: 08-May-2020

Expiry Date: 06-May-2020

150.00

District: Area:

Project Address: 15 FRED MASON ST

**Contractor Name:** 

Construction Purpose: IN-GROUND POOL

Legals:

190345

Address:

07-May-2019 000 09659600,0000

District:

1,000.00 Zone: 100.00

Area:

Project Address: 162 FIRST AVE

Contractor Name:

Construction Purpose: ABOVE GROUND POOL -51" H

Legals:

190355 Address: 28-May-2019 000 03457300.0000

18,000.00

150.00

District:

Area:

Zone:

Expiry Date: 27-May-2020

Project Address: 32 SOUTH RIVER RD

**Contractor Name:** 

Construction Purpose: IN-GROUND POOL ENCLOSURE

Legals:

Summary For This Run:

No. of POOL ENCLOSURE Listed :

**Total Construction Value:** 

Total Fees:

139,000.00

700.00

#### SEPTIC SYSTEM

[105] To [999] Permit Type:

Permit No.: ΑII District: ΑII Area: ΑII ΑII Plan: ΑII Lot: **Project Code:** Αll

Issue Date : [01 May 2019] To [31 May 2019]

Completed Date: All

BP5020 9 Page: Date: Jun 03, 2019 Time: 12:29 pm

Block: Αll Section: ΑII Town: ΑII **District Lot:** ΑII Zone: ΑII Permit Status: ΑII

Print Permit w/ No Inspections Since:

Print Name and Address: No (Hide Owner's Phone #)

Permit No. Owner Name Issue Date Roll No. **Project Value** Fee 181155 08-May-2019 000 10903750.0000 25,000.00 1,087.00 Address: District: Zone: Area: Expiry Date: 07-May-2020 Project Address: 2275 BOYERS RD **Contractor Name:** Construction Purpose: NEW SEPTIC SYSTEM Legals: 24-May-2019 000 04450200.0000 190168 30,000.00 1,109.00 Address: District: Zone: Expiry Date: 23-May-2020 Area: Project Address: 716 DUCLOS POINT RD **Contractor Name:** Construction Purpose: SEPTIC SYSTEM FOR SINGLE FAMILY DWELLING Legals: 190212 09-May-2019 000 11812500.0000 20,000.00 1,109.00 Address: District: Zone: Area: Expiry Date: 08-May-2020 Project Address: 4732 OLD HOMESTEAD RD **Contractor Name:** Construction Purpose: NEW SEPTIC SYSTEM Legals: 09-May-2019 000 04255400.0000 190336 15,000.00 381.00 Address: District: Zone: Area: Expiry Date: 08-May-2020 Project Address: 47 LAKESHORE RD **Contractor Name:** Construction Purpose: SEPTIC SYSTEM REPAIR Legals: 190340 22-May-2019 000 05216700.0000 14,000.00 381.00 Address: District: Zone: Expiry Date: 21-May-2020 Area: Project Address: 35 REGENT ST **Contractor Name:** Construction Purpose: REPAIR TO EXISTING TILE BED Legals: 190359 29-May-2019 000 02051000.0000 15,000.00 1,109.00 Address: District: Zone: Area: Expiry Date: 28-May-2020 Project Address: 22772 WEIR'S SIDEROAD Contractor Name:

Summary For This Run:

No. of SEPTIC SYSTEM Listed :

**Total Construction Value:** 

Legals:

Total Fees:

Construction Purpose: NEW SEPTIC SYSTEM

119,000.00

5,176.00

6

**DEMOLITION** 

Permit Type: [105] To [999]

Permit No.: District:

Αli All

Area: Plan :

ΑII All Lot: ΑII Project Code: ΑII

Issue Date:

[01 May 2019] To [31 May 2019]

Completed Date: All

BP5020 Date: Jun 03, 2019

All ΑII

Town: ΑII District Lot: AII Zone: All Permit Status: ΑII

Block:

Section:

Print Permit w/ No Inspections Since:

Print Name and Address:

(Hide Owner's Phone #) No

21

12:29 pm

Page:

Time:

Permit No. Owner Name Issue Date Roll No. Project Value Fee 190226 000 14088300.0000 01-May-2019 1,500.00 127.00 Address: District: Zone: Area: Expiry Date: 30-Apr-2020 Project Address: 312 WALTER DR **Contractor Name:** Construction Purpose: DEMOLISH DETACHED GARAGE Legals: 190295 09-May-2019 000 10890010.0000 6.000.00 528.00 Address: District: Zone: Area: Expiry Date: 08-May-2020 Project Address: 2538 OLD HOMESTEAD RD

**Contractor Name:** 

Construction Purpose: DEMO SFD

Legals:

190325

Address:

22-May-2019 000 14486000.0000

District:

10,000.00 Zone: 528.00

Area: Expiry Date: 21-May-2020 Project Address: 42 RIVERGLEN DR

**Contractor Name:** 

Construction Purpose: DEMOLISH SINGLE FAMILY DWELLING

Legals:

190337

Address:

07-May-2019 000 05348000.0000

District:

500.00 Zone:

127.00

Агеа: Expiry Date: 06-May-2020

Project Address: 327 PEFFERLAW RD Contractor Name:

Construction Purpose: DEMOLISH EXISTING GARAGE

Legals:

Address:

27-May-2019 000 13623300.0000

7.000.00

127.00

District:

Area:

Zone:

Expiry Date: 26-May-2020

Project Address: 22 EDITH ST

**Contractor Name:** 

Construction Purpose: DEMOLISH CABIN- NO PLUMBING

Legals:

190499

190427

Address:

30-May-2019 000 02281000.0000

3,500.00

211.00

District: Area:

Zone: Expiry Date: 29-May-2020

Project Address: 10064 OLD SHILOH RD

**Contractor Name:** Construction Purpose: DEMOLISH EXISTING CABIN

Legals:

Summary For This Run:

No. of DEMOLITION Listed: **Total Construction Value:** 

Total Fees:

6

28,500.00

1,648.00

#### **FARM BUILDING**

Permit Type : [105] To [999]

Permit No.: ΑII District: ΑII Area: Αli Αli Plan: Lot: ΑII

Project Code:

190117

Issue Date : [01 May 2019] To [31 May 2019]

Completed Date: All

ΑII

Block: Αli Section: ΑII Town: ΑII District Lot: ΑII Zone: ΑII

Permit Status:

ΑII Print Permit w/ No Inspections Since:

BP5020

Date:

Print Name and Address: No (Hide Owner's Phone #)

Jun 03, 2019

Page :

22

Time: 12:29 pm

Permit No. Owner Name Issue Date Roll No. **Project Value** Fee 423,000.00 07-May-2019 000 11978800.0000 1,584.00 Address:

District: Zone:

Area: Expiry Date: 06-May-2020

Project Address: 205 COUNTRY MILE LANE

**Contractor Name:** 

Construction Purpose: 60x120 FARM STORAGE BUILDING

Legals:

Summary For This Run:

No. of FARM BUILDING Listed:

**Total Construction Value:** 

423,000.00 1,584.00

Total Fees:

**ASSEMBLY OCCUPANCY - ALTERATION** 

Permit Type :

[105] To [999]

Permit No. : District:

Αll ΑII

Area:

181300

All

Plan: ΑII Lot: Αll ΑII

**Project Code:** 

Issue Date:

[01 May 2019] To [31 May 2019]

Completed Date: All Permit No. Owner Name Block: Αll Section: ΑII Town: ΑII

District Lot: ΑII Zone: ΑII Permit Status: ΑII

Print Permit w/ No Inspections Since :

BP5020

Date:

Print Name and Address:

No (Hide Owner's Phone #)

Page:

23

Time: 12:29 pm

Issue Date Roll No.

10-May-2019 000 14651800.0000 20,000.00

**Project Value** 

Jun 03, 2019

480.60

Fee

Address:

District: Area: Zone:

Expiry Date: 09-May-2020

Project Address: 319 THE QUEENSWAY S

**Contractor Name:** 

Construction Purpose: EXTEND AND ENCLOSE PORCH ADDITION

Legals:

Summary For This Run:

No. of ASSEMBLY OCCUPANCY - ALTERATION Listed:

**Total Construction Value:** 

Total Fees:

20,000.00 480.60

#### **INDUSTRIAL OCCUPANCY - NEW & ADDITION**



BP5020 Page: 24 Date: Jun 03, 2019 Time: 12:29 pm

Project Value

1,200,000.00

1,000,000.00

Zone:

Expiry Date: 09-May-2020

Zone:

Expiry Date: 20-May-2020

No (Hide Owner's Phone #)

Fee

26,542.14

10,423.04

Permit Type : [105] To [999]

Permit No. :

ΑII

District: Area:

ΑII All ΑII

ΑII

Owner Name

Lot:

Permit No.

180010

181154

Plan:

Project Code: Αll

Issue Date : Completed Date: All

[01 May 2019] To [31 May 2019]

Issue Date Roll No.

21-May-2019 000 09244000.0000

District: Area:

Project Address: 33 CHURCH ST

Block:

Town:

Zone:

Section:

**District Lot:** 

Permit Status:

Print Name and Address:

All

Αll

ΑII

Αli

ΑII

ΑII

Print Permit w/ No Inspections Since:

**Contractor Name:** Construction Purpose: CONSTRUCT BUILDING A & C AS SELF STORAGE

**BUILDINGS** 

Address:

Legals:

Address:

10-May-2019 000 10903750.0000

District:

Area:

Project Address: 2275 BOYERS RD

2

Contractor Name:

Construction Purpose: NEW TIRE SHOP WITH OFFICE SPACE 80'X120'

Legals:

Summary For This Run:

No. of INDUSTRIAL OCCUPANCY - NEW & ADDITION Listed :

**Total Construction Value:** 

**Total Fees:** 

2,200,000.00 36,965.18

#### **PLUMBING**

Permit Type : [105] To [999]

Permit No.: ΑII District: ΑII ΑII Area: Plan : ΑII ΑII Lot: Project Code: Αll

[01 May 2019] To [31 May 2019] Issue Date :

Completed Date: All Permit No. Owner Name

180270

Block: ΑII Section: ΑII Town: Αll District Lot: Αli

Zone: Αll ΑII Permit Status:

Print Permit w/ No Inspections Since:

BP5020

Date:

Print Name and Address: No (Hide Owner's Phone #)

**Project Value** 

Jun 03, 2019

Page:

Time:

25

12:29 pm

Fee

1,076.66

21-May-2019 000 09243500.0000 200,000.00 District: Zone:

Area: Expiry Date: 20-May-2020

Project Address: 33 CHURCH ST

**Contractor Name:** 

Roll No.

Issue Date

Construction Purpose: SITE SERVICING FOR SELF STORAGE BUILDINGS

Legals:

Address:

Summary For This Run:

No. of PLUMBING Listed:

**Total Construction Value:** Total Fees:

200,000.00

1,076.66